




Contrail</t



Ware River Rail-Trail Massachusetts



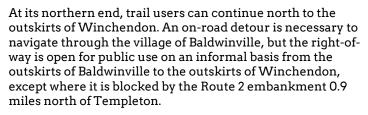
The Ware River Rail-Trail is an unpaved 15-mile rail-trail that stretches between Barre and Baldwinville, running through



The Ware River Rail-Trail is an unpaved 15-mile rail-trail that stretches between Barre and Baldwinville, running through Hubbardston and Templeton along the way.

Following along the Burnshirt River for a majority of the route, the wooded rail-trail runs between MA-122/ Worcester Road in Barre and Baldwinville Road in Baldwinville.

Although the rail-trail can be accessed via several road crossings along the route, it is often used as an out-andback trail. Given the rougher surface of the trail, it is popular with those interested in mountain biking or snowmobiling. Near the southern end of the trail, there is a kayak launch and a gravel parking area off Old Worcester Road.



At its southern end, the <u>Mass Central Rail Trail</u> is 0.25 miles west along MA-122/Worcester Road.







States: Massachusetts Counties: Worcester Length: 15miles Trail end points: Baldwinville Rd (Baldwinville) to MA-122/Worcester Rd (Barre) Trail surfaces: Ballast,Dirt,Grass,Gravel Trail category: Rail-Trail Trail activities: Mountain Biking,Snowmobiling,Walking

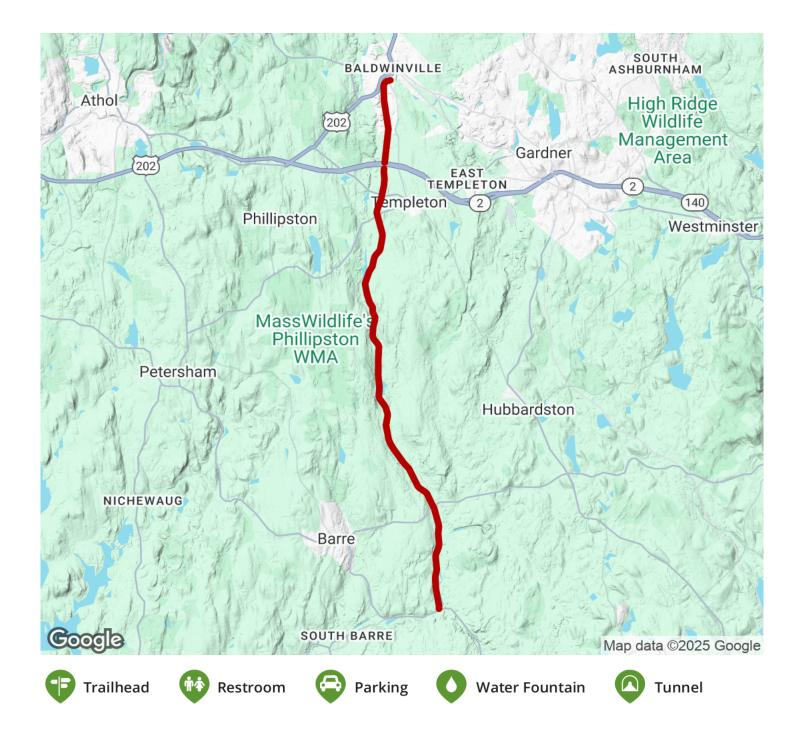
Parking & Trail Access

Parking is available near the southern end of the trail at a gravel parking area off Old Worcester Road by the kayak launch. Visit the <u>TrailLink map</u> for detailed directions.



TrailLink.com







TrailLink.com