



2025

TrailLink Unlimited 🔯




Guides 🖘 🔝 😍









Allegheny **National** Forest-Kellettville to Nebraska Trace


Pennsylvania



Allegheny National Forest - Kellettville to Nebraska Trace

Pennsylvania

The route is primitive and unimproved. The trail crosses several streams that are not bridged. The trail follows the scenic Tionesta



The route is primitive and unimproved. The trail crosses several streams that are not bridged. The trail follows the scenic Tionesta Creek with lots of great scenery and fishing.





Allegheny National Forest - Kellettville to Nebraska Trace

Pennsylvania

States: Pennsylvania **Counties:** Forest Length: 12miles

Trail end points: Kellettville to Nebraska

Recreation Area

Trail surfaces: Dirt, Grass
Trail category: Rail-Trail

Trail activities: Fishing, Walking, Cross

Country Skiing

Parking & Trail Access

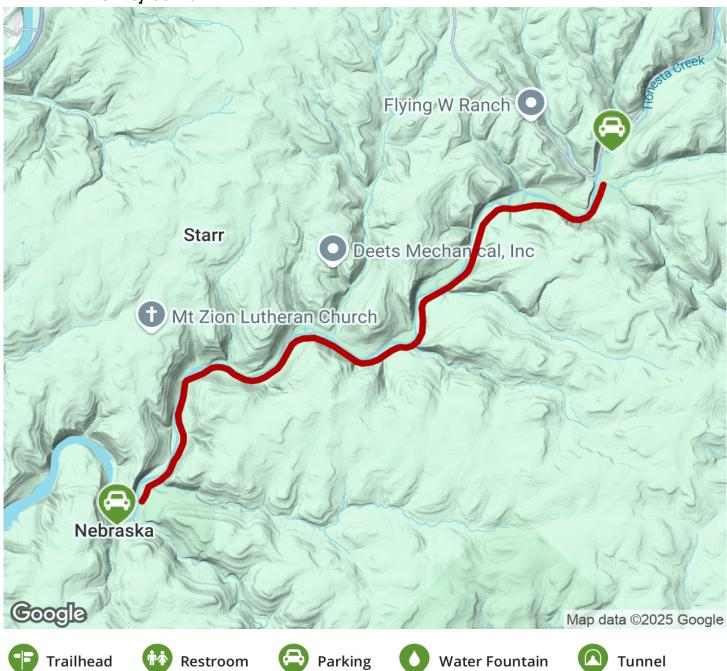
The trail starts in the Kellettville Campground and ends at the boat launch at the Nebraska Bridge. Parking is available at both sites.





Allegheny National Forest - Kellettville to Nebraska Trace

Pennsylvania











Water Fountain



