




Contrail</t



Briarcliff-Peekskill Trailway New York



The Briarcliff-Peekskill Trailway is a 12-mile linear park that runs from the town of Ossining north to Westchester County's Blue



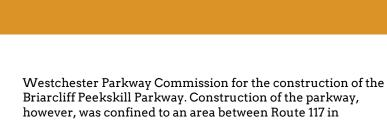
The Briarcliff-Peekskill Trailway is a 12-mile linear park that runs from the town of Ossining north to Westchester County's Blue Mountain Reservation in Peekskill.

About the Route

The trailway affords walkers many beautiful vistas along the way, including views of water cascading over the magnificent stone spillway at Westchester County's Croton Gorge Park and a view of the Hudson River from the 560-foot high Spitzenberg Mountain at Blue Mountain Reservation.

Trail History

The trail is built on land originally acquired in 1929 by the



however, was confined to an area between Route 117 in Pleasantville and the New York State National Guard Armory in Ossining. In 1977, the remaining right-of-way was redesignated a trailway.



TrailLink.com



States: New York Counties: Westchester Length: 12miles Trail end points: Ryder Rd. (Ossining) to Blue Mountain Park, 435 Welcher Ave (Peekskill) Trail surfaces: Asphalt,Dirt,Grass Trail category: Greenway/Non-RT Trail activities: Walking,Cross Country Skiing

Parking & Trail Access

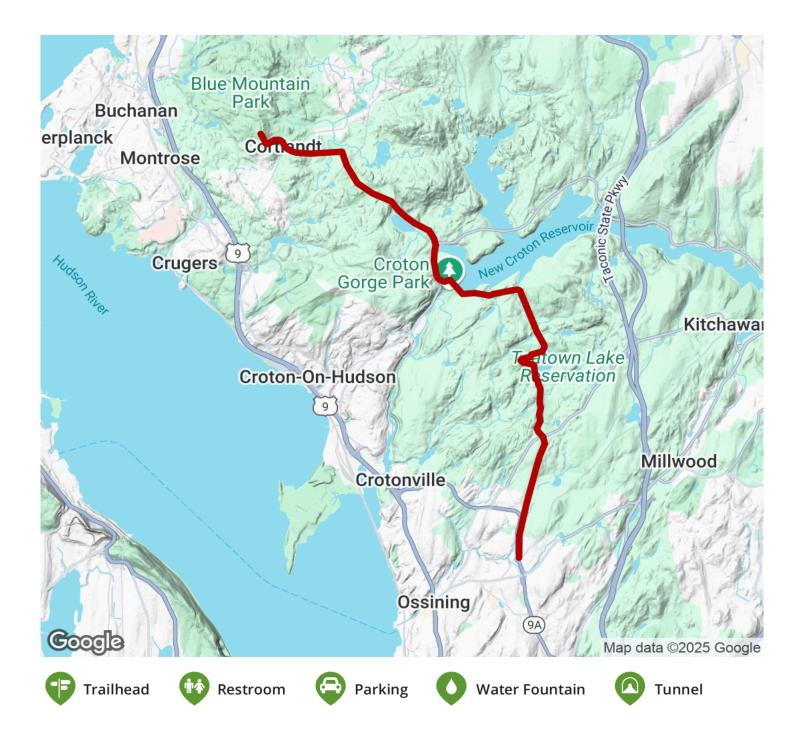
The Briarcliffs-Peekskill Trailway runs between Ryder Rd. (Ossining) and Blue Mountain Park, 435 Welcher Ave (Peekskill), where parking is available.

Please see <u>TrailLink Map</u> for detailed directions.



TrailLink.com







TrailLink.com