



2025

TrailLink Unlimited 🔯




Guides 🕫 🤝










Cowanshanno ck Trail

Pennsylvania



The scenic 1.1-mile Cowanshannock Trail is a great pathway for hikers, walkers, and bikers. The trail follows the Cowanshannock



on the left side. Continue another 0.3 of a mile to see Buttermilk Falls on the right. The trail ends at a cul-de-sac on the banks of the creek.

The scenic 1.1-mile Cowanshannock Trail is a great pathway for hikers, walkers, and bikers.

The trail follows the Cowanshannock Creek on an abandoned Pennsylvania Railroad Company corridor. In the early part of the 20th century, the trail corridor was used to haul coal mined by the Kittanning Iron and Steel Manufacturing Company as well as brick made by the Cowanshannock Brick and Manufacturing Company and the Willard Brick Company. At the northern end of the trail, trail users can connect to the <u>Armstrong Trails</u>.

Leaving the Bernard Snyder Picnic Area, the trail navigates a beautifully landscaped area with views of the Allegheny River. 0.8 miles along, the trail comes to a steel and wooden bridge with a spring runoff from the hillside





States: Pennsylvania **Counties:** Armstrong Length: 1.1miles

Trail end points: 282 State Rte 1033

(Kittanning) to 503 McMillen Rd. (Kittanning)

Trail surfaces: Crushed Stone
Trail category: Rail-Trail

Trail activities: Bike, Fishing, Mountain

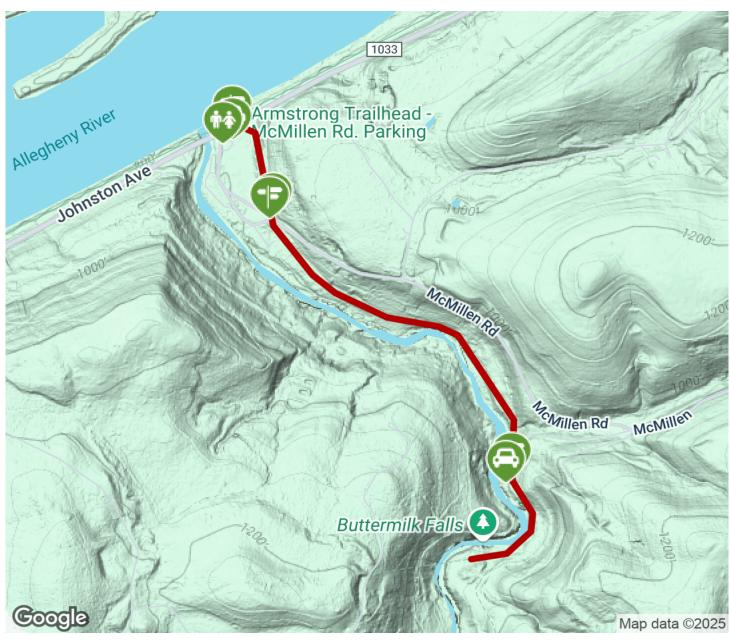
Biking, Walking

Parking & Trail Access

Parking can be found along the trail at 282 State Rte 1033.











Restroom



Parking



Water Fountain



Tunnel

