





Contrail</t



Pikes Peak Greenway Trail *Colorado*



The Pikes Peak Greenway Trail runs 17 miles throughout Colorado Springs, from just south of the United States Air Force Academy to

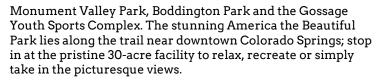


The Pikes Peak Greenway Trail runs 17 miles throughout Colorado Springs, from just south of the United States Air Force Academy to the El Pomar Youth Sports Park.

About the Route

The trail has a mix of surfaces, including asphalt, concrete, crushed stone and dirt, all but the skinniest of bike tires should be able to traverse the terrain without any trouble. Running primarily along Monument Creek and Fountain Creek, the trail offers a peaceful journey next to the water, with more dramatic views of Pikes Peak and other mountains in the distance.

The Pikes Peak Greenway Trail also provides direct access to a number of parks in Colorado Springs, including



Connections

The popular trail connects at both ends to other long regional trails: in the north, the <u>New Santa Fe Regional Trail</u> continues to Monument and Palmer Lake, while the <u>Fountain Creek</u> <u>Regional Trail</u> in the south winds along the waterway to Fountain (although portions may be closed due to flooding).

As the spine of the Colorado Springs trail system, the Pikes Peak Greenway Trail also offers connections to a number of other neighborhood paths, including the <u>Bear Creek Trail</u>, <u>Mesa Springs Greenway</u>, <u>Midland Trail</u>, <u>Sinton Trail</u> and <u>Templeton Gap Trail</u>.



TrailLink.com



States: Colorado Counties: El Paso Length: 17miles Trail end points: New Santa Fe Regional Trail at E Woodmen Rd to Fountain Creek Regional Trail at El Pomar Youth Sports Park (Colorado Springs)

Trail surfaces: Asphalt,Concrete,Crushed Stone,Dirt

Trail category: Greenway/Non-RT Trail activities: Bike,Inline

Parking & Trail Access

The Pikes Peak Greenway Trail runs between the New Santa Fe Regional Trail at E Woodmen Rd (Colorado Springs) and the Fountain Creek Regional Trail at El Pomar Youth Sports Park (Colorado Springs), where there is parking.

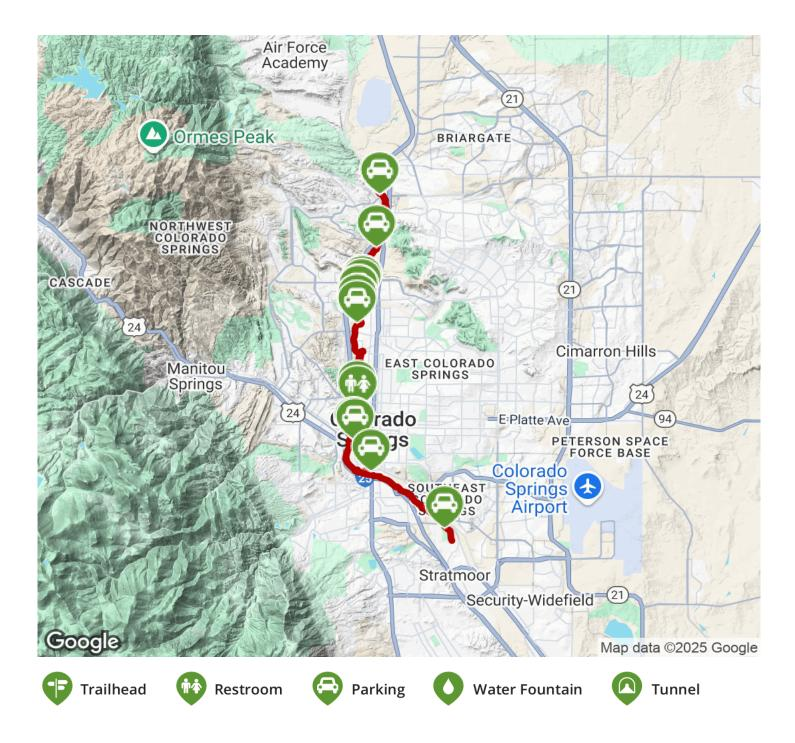
Parking is available at:

- Goose Gossage Skatepark, 3950 Mark Dabling Blvd (Colorado Springs)
- Monument Valley Park, 170 W Cache La Poudre St (Colorado Springs)
- America the Beautiful Park, 126 Cimino Dr (Colorado Springs)

Visit the <u>TrailLink map</u> for all parking options and detailed directions.









TrailLink.com