




TrailLink UnlimitedGuides



Empire Township Trail Minnesota

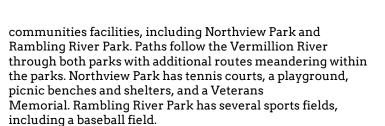


Enjoy scenic views of the Vermillion River as the Empire Township Trail follows a former rail line south from the Empire Township



Enjoy scenic views of the Vermillion River as the Empire Township Trail follows a former rail line south from the Empire Township through fields and woodlands into downtown Farmington. The trail parallels an active raii line for the first 0.6 miles from the northern-most trailhead, which has a trail map, a bench, and a garbage bin. There are more benches and trash receptacles along the trail, as well as a pavilion park shelter by the Kuchera Entrance (marked with a sign at Willow St & 4th St). The smooth and level paved path is accessible for those using mobility aids and for families with strollers.

Coming out of the woods, the trail splits several times with short paths providing access to several neighborhoods and downtown Farmington. Continuing in several directions, the trail provides connections between



Rambling along the river through fields and woods, the Empire Township Trail provides alternative connections between neighborhoods, schools, local businesses, parks, and community facilities. Whether you are commuting to work or school, going for bike ride, visiting a friend, headed downtown, or just want to spend some time in nature, the Empire Township Trail is a great option.



TrailLink.com



States: Minnesota Counties: Dakota Length: 2miles Trail end points: 205th St W (Farmington) to Northview Park (17 Elm St) Trail surfaces: Asphalt Trail category: Rail-Trail Trail activities: Bike,Wheelchair Accessible,Walking

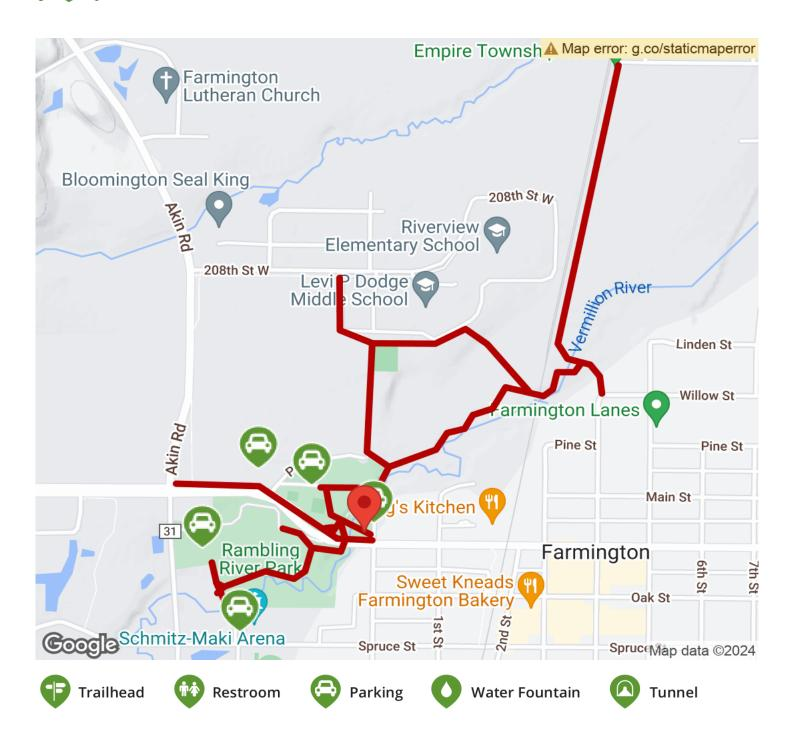
Parking & Trail Access

Parking is available in several lots by Northview Park and by Rambling River Park. View the TrailLink map for all locations and detailed directions.



TrailLink.com







TrailLink.com